

RECCo Meta Data Catalogue

CoMC Update July 2023

Background

- RECCo are undertaking this exercise to support:
 - Open Data Framework
 - Schedule 12 Data Access Schedule Review of the Approach to release of data
- This will also:
 - Tie multiple data sources EMAR, DAM [and UK Link Manual]
 - Clarity on Data Item Ownership at a Code level

Meta Data Matrix

DAM has been used and additional columns added to enable capture in one place.

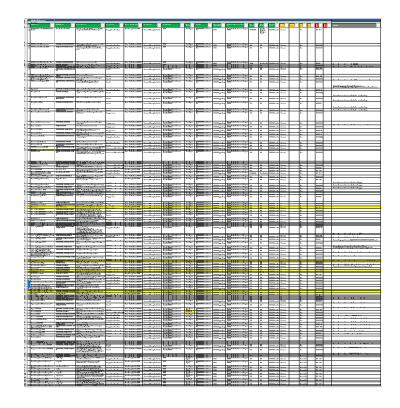
Snip is approximately one third of the Matrix!

We do think that this is an important piece of work to perform ...

But it is enormously complex.

We are doing this as the CDSP (this was something that came through the Cross Code Steering Group), and JO are involved in this work too.

Need to ensure that DSC parties are happy with the outcomes



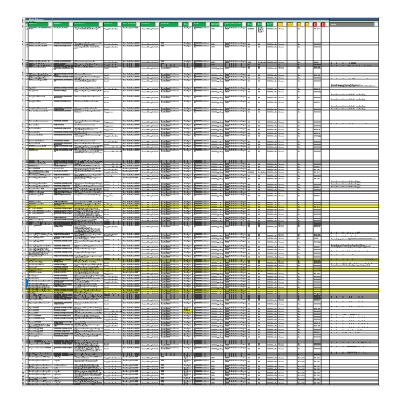
Timelines

We have been asked to finalise this by end of July ...

We cannot perform a full industry consultation prior to submission to RECCo – we expect that this will be part of the next stage.

But we think that there will be some of the data that you will be interested in.

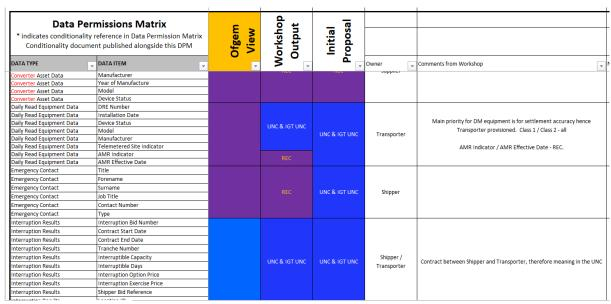
We have done some work previously with 'interested' parties following 'volunteering' at CoMC in 2020!



What do we need to discuss?

We think that the following are worthy of discussion with ['the volunteers']:

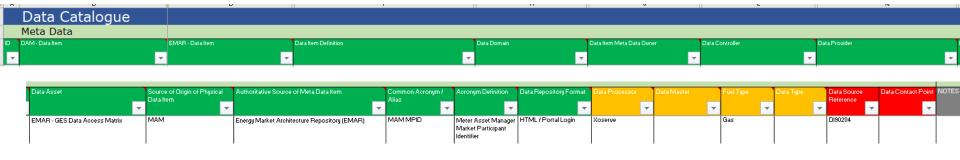
- Data Item Meta Data Owner
 - We have the June 2020
 ownership model (see
 opposite) ... if we are
 classifying differently from
 'Workshop Output' we will
 highlight
- Data Classification
 - Follows the 'Presumed Open' approach, except:
 - personal data or
 - commercially sensitive
 - If we have changed the classification, we'll highlight and share the reason that we think it's different



What we don't think we need to discuss?

We DON'T think that the following is something that you're interested in:

- Physical Mapping from DAM to EMAR [to UKL]
- Data Controller this is always RECCo for GES
- Data Provider the party that provides the data to GES very physical either CDSP (UKL) or CSS (or MAM)
- Source of data (some might be relevant as we go through ... but still very physical)
- Authoritative Source of Data always EMAR for GES data
- Acronyms / Aliases probably leave this to RECCo to define



Conclusions / Next Steps

Are CoMC happy with the approach?

Any more 'volunteers'?

Any others than need an invite to 'volunteer'?